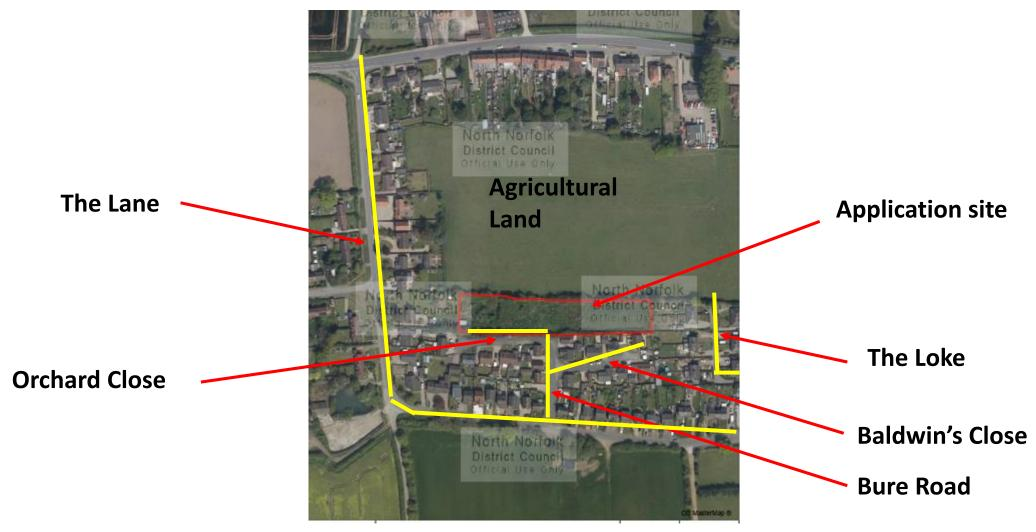
# APPLICATION REFERENCE: PF/19/1648

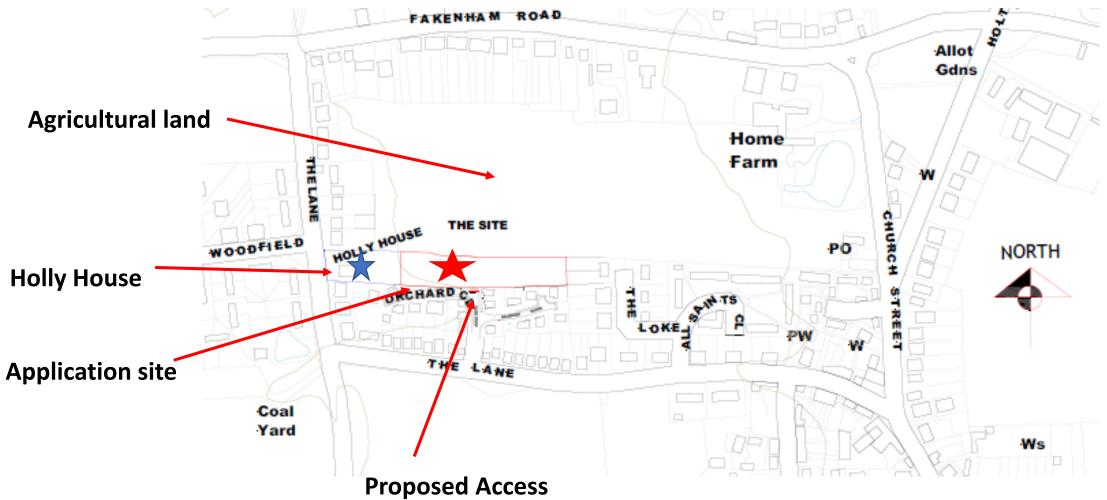
LOCATION: Land to the Rear of Holly House, The Lanes, Briston **PROPOSAL**: Erection of 9 dwellings with attached garages (3 no. two-storey detached dwellings, 2 no. two-storey semi-detached dwellings and 4 no. semi-detached chalet bungalows); associated access road and driveways



### **SITE LOCATION AERIAL IMAGE**

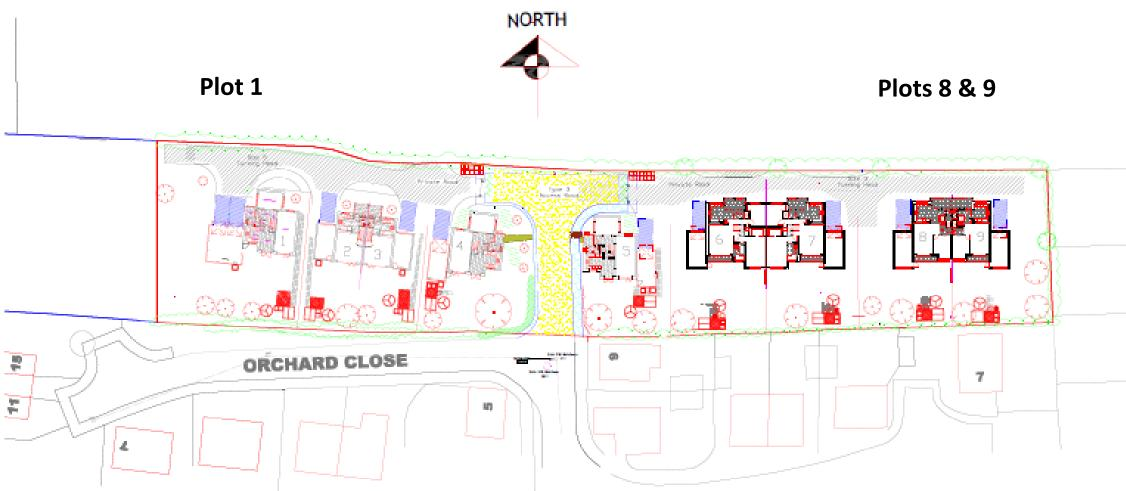


# SITE LOCATION PLAN





### **AMENDED SITE LAYOUT PLAN**



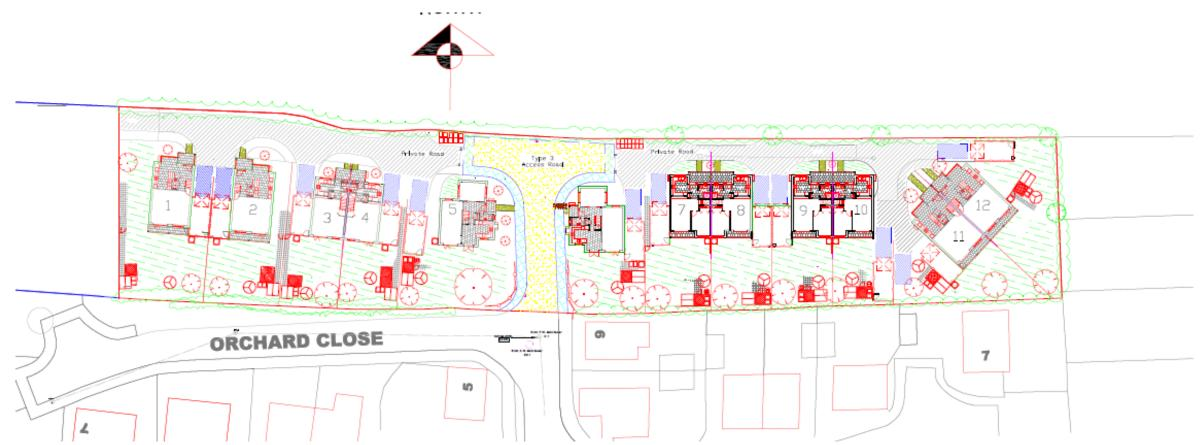


# **PREVIOUS SITE LAYOUT PLAN FOR 9 DWELLINGS**






# **APPROVED SITE LAYOUT PLAN FOR PF/15/1746**





### **PLOT 1: PROPOSED ELEVATIONS**



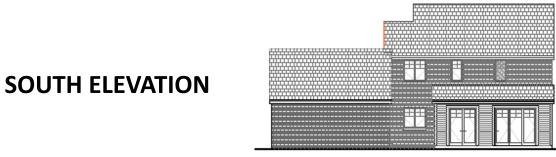
#### EAST ELEVATION

NORTH ELEVATION

SOUTH ELEVATION

EAST ELEVATION

WEST ELEVATION



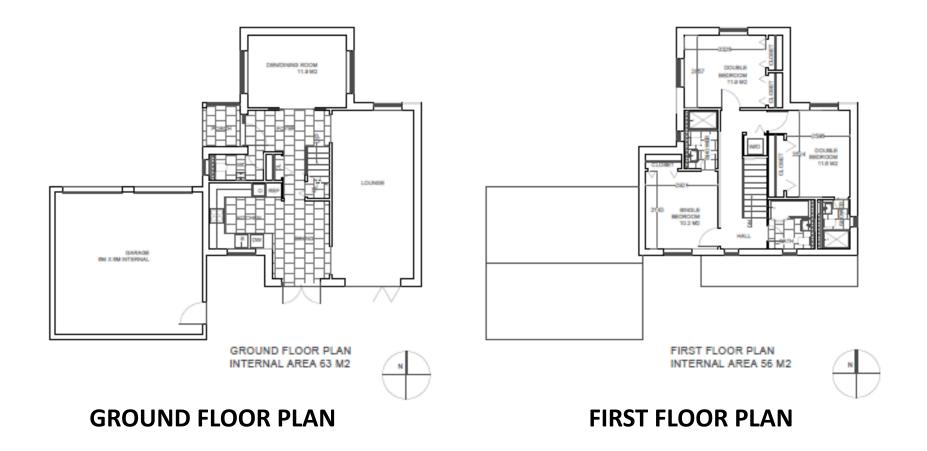


#### WEST ELEVATION



Application Reference: PF/19/1648

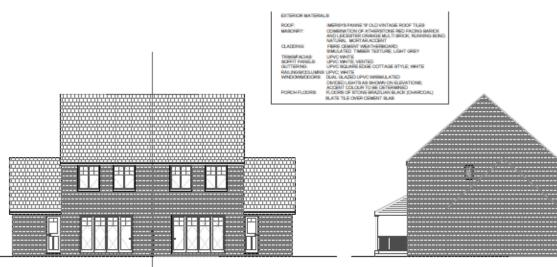
# **PLOT 1: PROPOSED FLOOR PLANS**





Application Reference: PF/19/1648

### **PLOTS 2 & 3: PROPOSED ELEVATIONS**



#### SOUTH ELEVATION

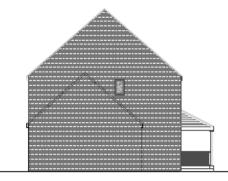


NORTH ELEVATION



**SOUTH ELEVATION** 





#### WEST ELEVATION



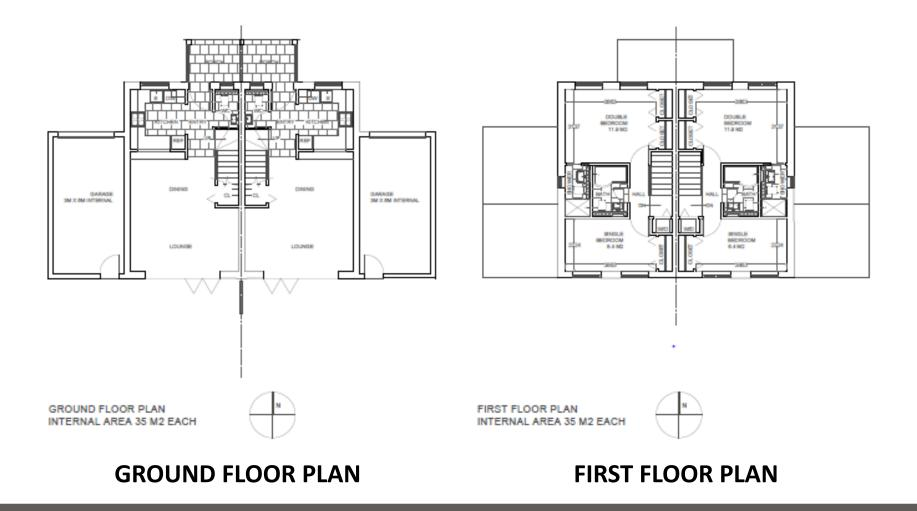
Application Reference: PF/19/1648

north-norfolk.gov.uk

**EAST ELEVATION** 

WEST ELEVATION

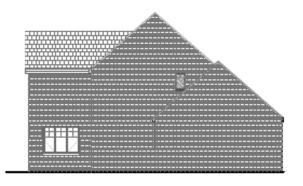
# PLOTS 2 & 3: PROPOSED FLOOR PLANS





Application Reference: PF/19/1648

### **PLOT 4: PROPOSED ELEVATIONS**



EAST ELEVATION

NORTH ELEVATION

HE.



WEST ELEVATION

EAST ELEVATION



Ŧ

#### SOUTH ELEVATION

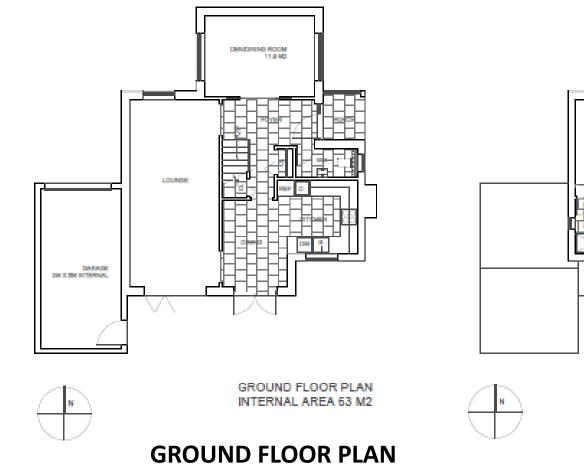
NORTH ELEVATION

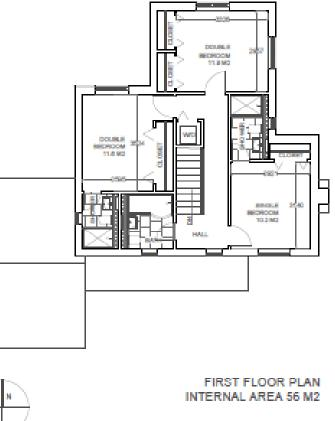
SOUTH ELEVATION



Application Reference: PF/19/1648

# **PLOT 4: PROPOSED FLOOR PLANS**



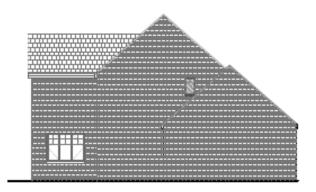


#### **FIRST FLOOR PLAN**



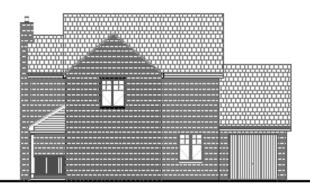
Application Reference: PF/19/1648

### **PLOT 5: PROPOSED ELEVATIONS**



#### **EAST ELEVATION**

EAST ELEVATION



NORTH ELEVATION

NORTH ELEVATION




WEST ELEVATION



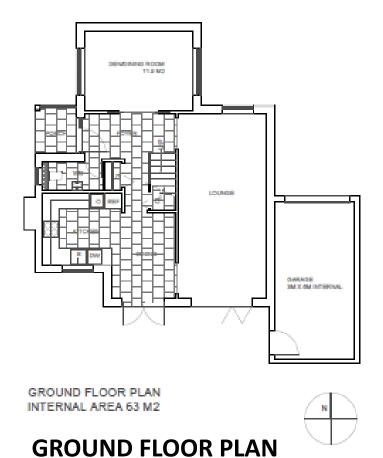
#### **SOUTH ELEVATION**

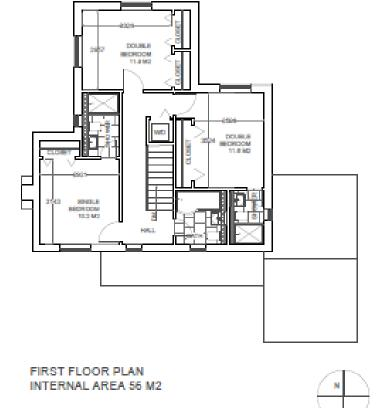
SOUTH ELEVATION



Application Reference: PF/19/1648

# **PLOT 5: PROPOSED FLOOR PLANS**

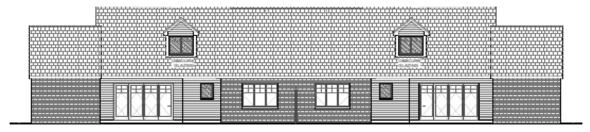






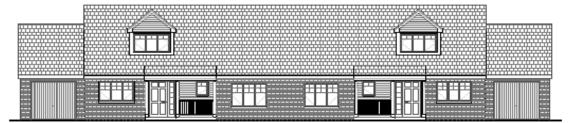


### **PLOTS 6 & 7: PROPOSED ELEVATIONS**




#### SOUTH ELEVATION

SOUTH ELEVATION




#### NORTH ELEVATION



WEST ELEVATION

EAST ELEVATION



Application Reference: PF/19/1648

### **PLOTS 6 & 7: PROPOSED FLOOR PLANS**

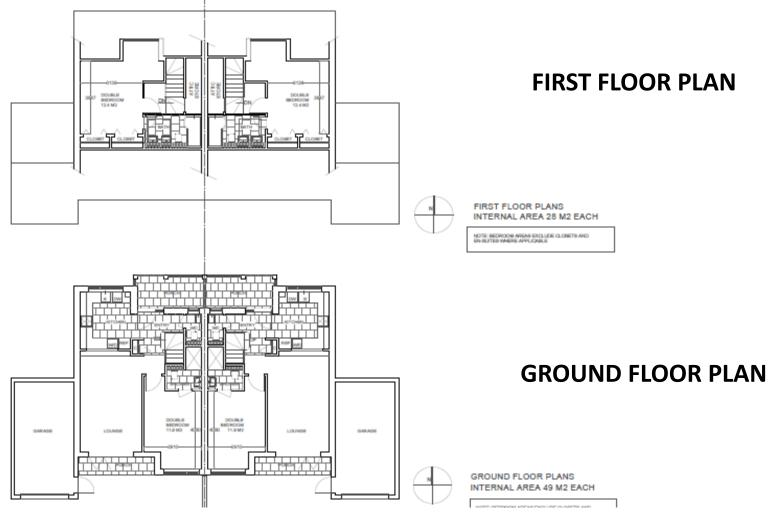








# PLOTS 8 & 9: PROPOSED FLOOR PLANS





### **VIEW OF SOUTH BOUNDARY FROM ORCHARD CLOSE**



Native hedge on southern site boundary



# **VIEW OF PROPERTIES ON ORCHARD CLOSE**



Mixture of single-storey and two-storey properties



# **VIEW FROM BURE ROAD LOOKING NORTH**



NORTH NORFOLK DISTRICT COUNCIL

**Proposed Site** 

Access

### VIEW OF SITE LOOKING NORTH FROM BALDWIN'S CLOSE





### VIEW FROM THE LANE TOWARDS BURE ROAD JUNCTION





### VIEW LOOKING TOWARDS SITE FROM THE LANE/BURE ROAD JUNCTION



**Proposed Access** 



### VIEW OF PROPERTIES ON THE LOKE (SITE DIRECTLY BEHIND REAR GARDENS)





### VIEW FROM SITE LOOKING WEST (HOLLY HOUSE IN DISTANCE)



Agents photograph taken from D&A



Application Reference: PF/19/1648

# **VIEW FROM SITE LOOKING EAST**



Agents photograph taken from D&A



### **VIEW OFNORTHERN BOUNDARY (LOOKING WEST)**



Agents photograph taken from D&A



**Holly House** 

# **VIEWS OF NORTHERN SITE BOUNDARY**





### RECENT VIEW LOOKING NORTH FROM PROPOSED ACCESS (Site currently overgrown)





Application Reference: PF/19/1648

### VIEW LOOKING SOUTH ALONG BURE ROAD FROM SITE ACCESS TOWARDS THE LANE





Application Reference: PF/19/1648

# **MAIN ISSUES**

- Principle
- Affordable housing and density
- Design, housing density and housing mix
- Landscape, biodiversity and trees
- Highways
- Residential amenity
- Environmental considerations



# RECOMMENDATION

APPROVAL subject to conditions covering the following matters and any others deemed necessary by the Head of Planning:

- Time limit commencement
- External materials
- Air source heat pumps
- Removal of PD rights for openings/windows,
- CEMP and hard and soft landscaping
- Retention of hedgerows (min 3m in height to south/2.4m to north)
- Tree protection and retention
- Highways and parking
- External lighting

### Final wording of conditions to be delegated to the Head of Planning

